

## Malibu Community Lands Public Meeting











## Agenda



- Introduction
- Project Overview
- Breakout Groups
- Q&A / Group Discussion
- Next Steps





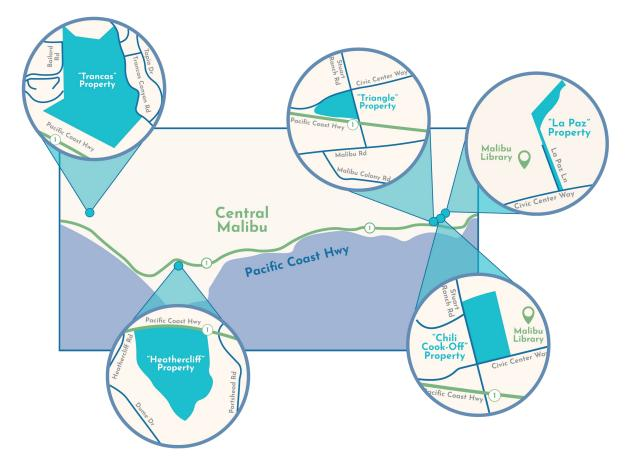
## Introductions



## Meeting Logistics



- This is a hybrid meeting
- All participants will be able to participate in the discussions
- Please hold question until the Q&A session







- In 2012, the Parks and Recreation Commission gathered information from Malibu residents and stakeholders in the community on opinions on parks, facilities and program needs.
- As a lot of things may have changed since the last survey that was done over a decade ago, the City has developed an innovative outreach program designed to engage a diverse cross-section of the community.

## **Outreach Program Goals**



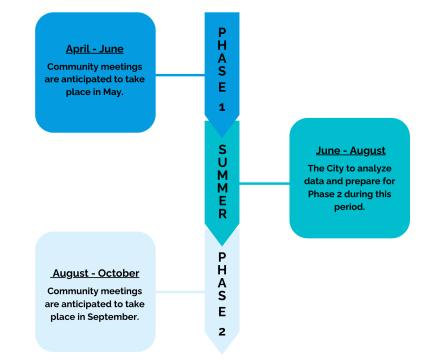
The goal of this initiative is to facilitate meaningful dialogue among community members to ensure the future use of these lands aligns with the long-term needs and aspirations of the entire Malibu community.



## **Project Timeline**



- We are currently in Phase 1 to collect initial feedback on the types of uses the community prefers
- In Phase 2, we will be looking for more narrow feedback and specifics for each community land



#### City of Malibu

## **Tonight's Goals**

- Collect your feedback on the types of uses you would like to see for these community lands
  - Phase 1 will collect your <u>general</u> <u>feedback</u> on the types of uses you want to see in Malibu
  - Phase 2 will build on Phase 1 and collect your feedback on what you want to see for each land
- Answer any questions you may have





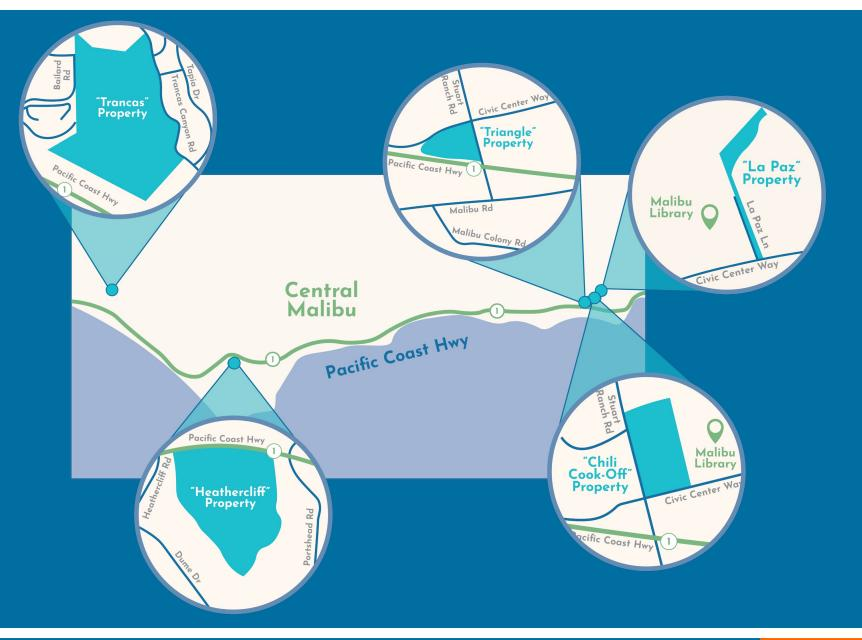




# Where are the community lands located?





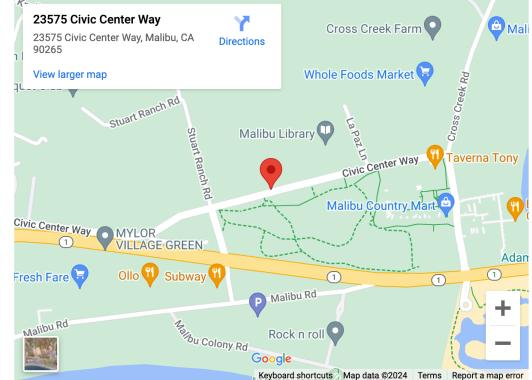




## "Chili Cook-Off"

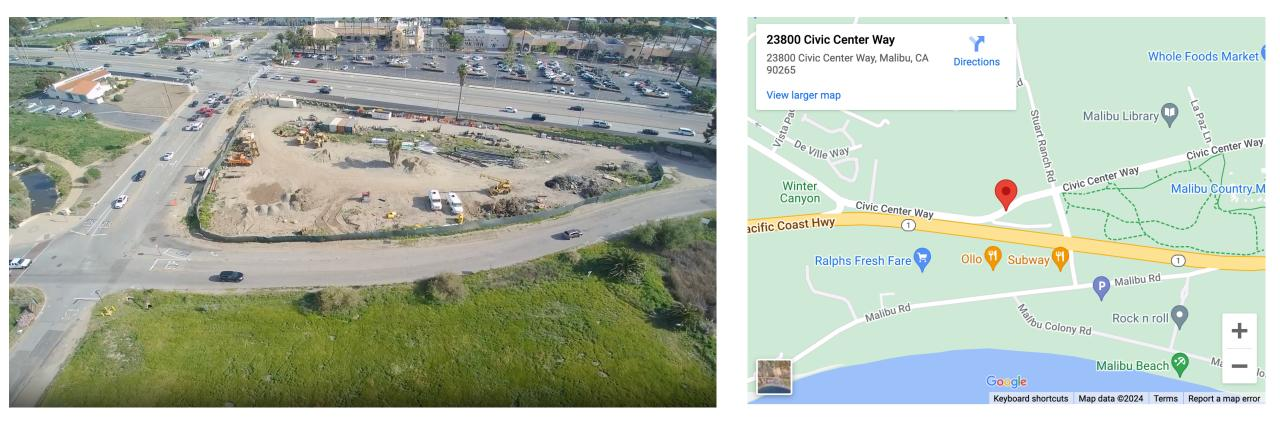






## "Triangle"





## "Heathercliff"



und Mesa Dr

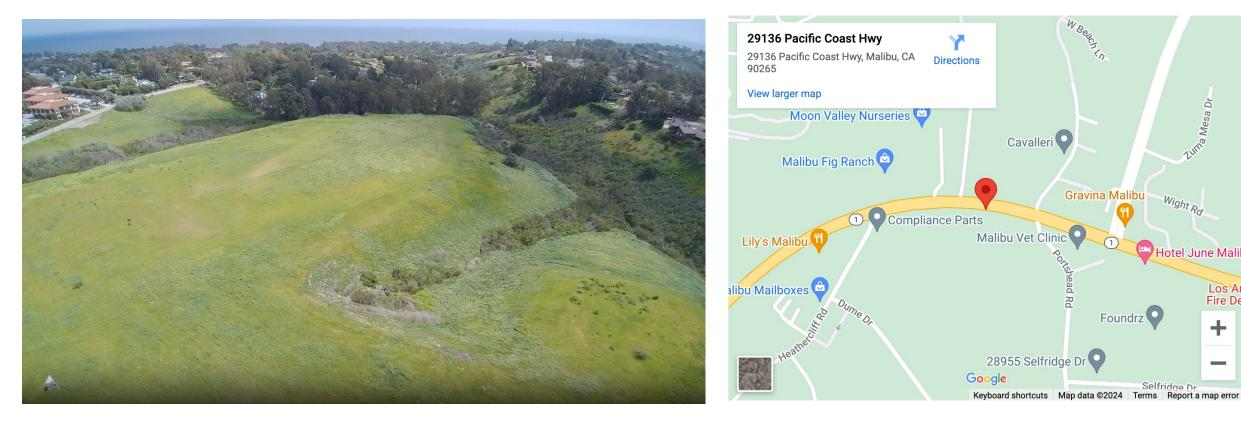
Wight Rd

Hotel June Mali

Los A


Fire De

+



## "Trancas"

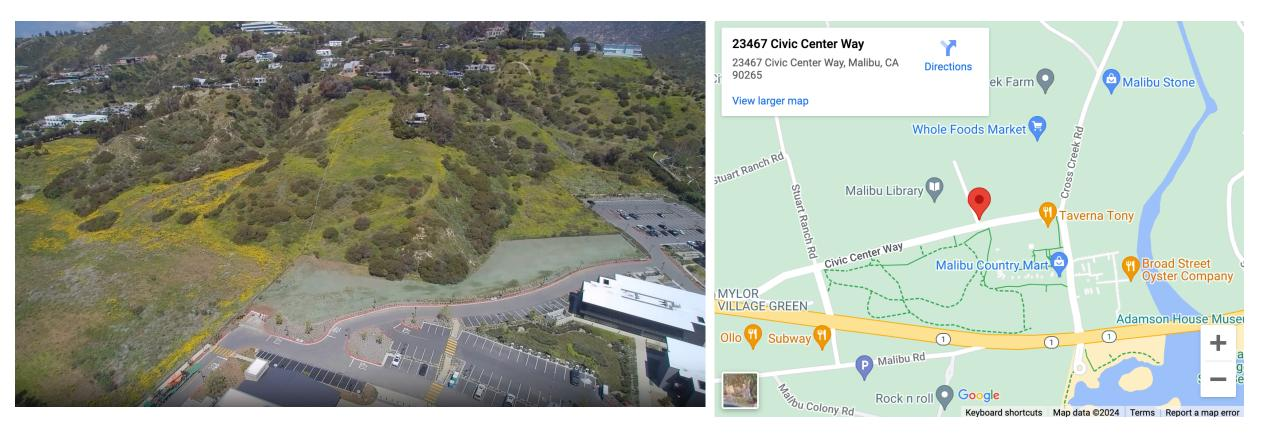






### "La Paz"







# **Breakout Groups**

Zoom attendees will be their own break out group. Please use the raised hand feature to participate.

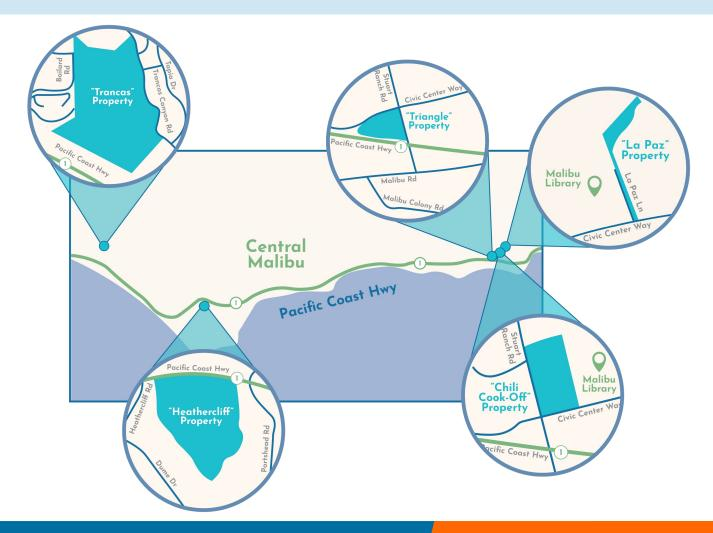


## **Breakout Group Discussions**



- What do you envision for these lands? (Reminder: We <u>are not</u> discussing the design and development of these lands at this time)
- What kinds of uses can the entire Malibu community benefit from?

Q&A session to come!





# Group Discussion and Q&A

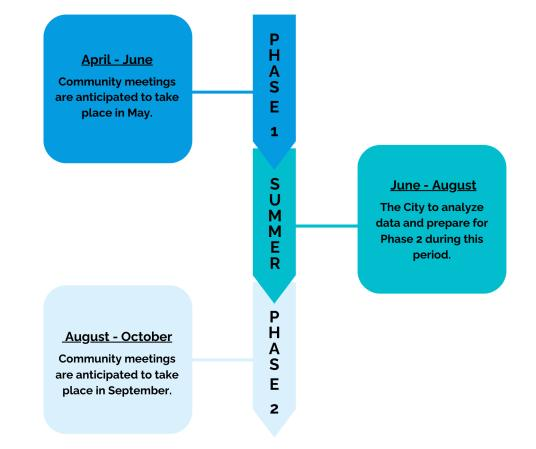
Zoom attendees: Please submit written questions via Q&A feature.



## **Project Timeline**



- We are currently in Phase 1 to collect initial feedback on the types of uses the community prefers
- In Phase 2, we will be looking for more narrow feedback and specifics for each community land







	Location	Date	Time
Community Meeting #2	Dukes	Wednesday, May 29	6 p.m.
Pop-Up Event #1	Senior Lunch – City Hall	Thursday, May 23	12 p.m.
Pop-Up Event #2	Malibu Farmers Market	Sunday, May 26	9 a.m 12 p.m.
Community Meeting #3	Location TBD	Thursday, June 13	6 p.m.



## Stay Involved





Community Lands Calendar Public Input Received Resources ~



Contact





#### Background

The City of Malibu currently owns five parcels of vacant land spanning just over 61 acres. To ensure the future of these community lands aligns with the community's priorities, the City of Malibu is launching a robust outreach and engagement program to collect your feedback.

Throughout this process, the City's primary goal is to gather extensive input on what types of public facilities the community prefers for these five spaces. Your feedback will help ensure the future facilities address long-term needs and aspirations of the entire Malibu community.



MalibuCommunityLands.org MalibuCommunityLands@MalibuCity.org